

# Project Area Master Plan

# UPMC SHARYSIRE HOSPITAL

## AGENDA FOR PLANNING COMMISSION OVERVIEW

- UPMC Shadyside Strategic Vision, John Innocenti, President UPMC Presbyterian Shadyside
- Community Meetings/ Concessions, Sean Logan, VP of Corporate Relations **UPMC**
- Master Plan Overview, David Jaeger, Harley Ellis Devereaux
- Planning Commission Questions & Discussion, John Krolicki, VP of Facilities & Support Services UPMC Presbyterian Shadyside



## UPMC SHADYSIDE STRATEGIC VISION

### **UPMC Shadyside**

- Background
- **Growth Projection** 
  - No bed growth
  - 2% outpatient growth

### Master Facility Plan Focus

- Parking
  - Decade long parking issue
  - Purchased Luna property
  - Worked with community on size and access
  - Eliminating offsite parking
- Center for Innovative Science
  - Personalized medicine, cancer biology and biology of aging
  - Purchased Ford Motor Company building
  - NIH funding
  - Maintain historic site
  - Addition of 375 jobs in Pittsburgh
- Privatization of UPMC Shadyside
  - Industry standard
  - Converting semi-private rooms (70%), to private 317/450
  - Require demolition of nursing school building
- Relationships



### COMMUNITY MEETINGS

#### PAST MEETINGS

- \* COMMUNITY MEETING #1: 2.8.11
- COMMUNITY MEETING #2: 9.15.11
- COMMUNITY MEETING #3: 10.4.11
- \* SHADYSIDE CHAMBER OF COMMERCE: 10.4.11
- \* OPDC STEERING COMMITTEE MEETING: 10.5.11
- \* COMMUNITY MEETING #4: 11.16.11
- \* BCC & NEIGHBORHOOD DELEGATES MEETING: 12.13.11
- \* BCI MEETING: 12.13.11
- \* SHADYSIDE CHAMBER OF COMMERCE MEETING: 1.3.12
- \* BCI and BCC MEETING: 1.5.12
- \* SHADYSIDE IMP SENT TO COMMUNITY/POSTED: 1.18.12
- \* SHADYSIDE IMP "Traffic, Parking and Pedestrian Study" SENT to COMMUNITY/POSTED: 1.19.12
- \* FORMAL DESIGN REVIEW 2.28.12
- \* REVISED SHADYSIDE IMP SENT TO COMMUNITY/POSTED: 3.6.12
- PLANNING COMMISSION BRIEFING SESSION 3.20.12

#### **FUTURE MEETINGS**

- \* PLANNING COMMISSION PUBLIC HEARING 5.15.12
- \* CITY COUNCIL PUBLIC HEARING TBD
- × CITY COUNCIL IMP VOTE PRIVATE SESSION TBD

## CONCESSIONS

### Parking & Luna Site

- 1. Eliminated Luna surface lot (150 Spaces)
- 2. Reduced Luna Garage Site to 1,000 spaces (from 1,200)
- 3. Eliminated Cypress Street access point
- 4. Eliminated Woodworth Street access point
- 5. Eliminated Towerview and Penn Circle parking facilities for Shadyside employees
- 6. DPW's requirements for Gross Street improvements
- 7. Provided additional landscape buffers along Cypress St. and the entrance drive, additional screening for Alley Way Auto Body
- 8. Limiting Gross Street entrance/exit, to emergency exit only
- 9. UPMC shall perform a traffic study not less than 3 years after parking deck opening

### Hospital

- 1. Eliminated building on Baum side in LNC District, commitment to "greening" the site
- 2. Agreed to leave parking meters on Centre between Aiken and Graham
- 3. No further master plan improvements along Aiken Ave., moving hospital mass away from Aiken
- 4. No zoning change to Outpatient Building or Shadyside Place, requested by community groups
- 5. Peer review of traffic study paid for by UPMC, utilized L. Robert Kimble (recommended by community groups)
- 6. Increased buffer with Café Sam to 25 feet, 0' required in UNC District

### CIS

- 7. One access point for cars off Cypress
- 1. Recognize and repurpose of historic building assuming inefficiencies with original structure
- 2. Reduce building area from 400,000 gsf to 350,000 gsf
- 3. Commitment to 1<sup>st</sup> floor retail on a portion of Centre Avenue
- 4. Removing one story from original proposal along Centre side of building

## TEN YEAR REVELOPMENT - OVERALL

uses



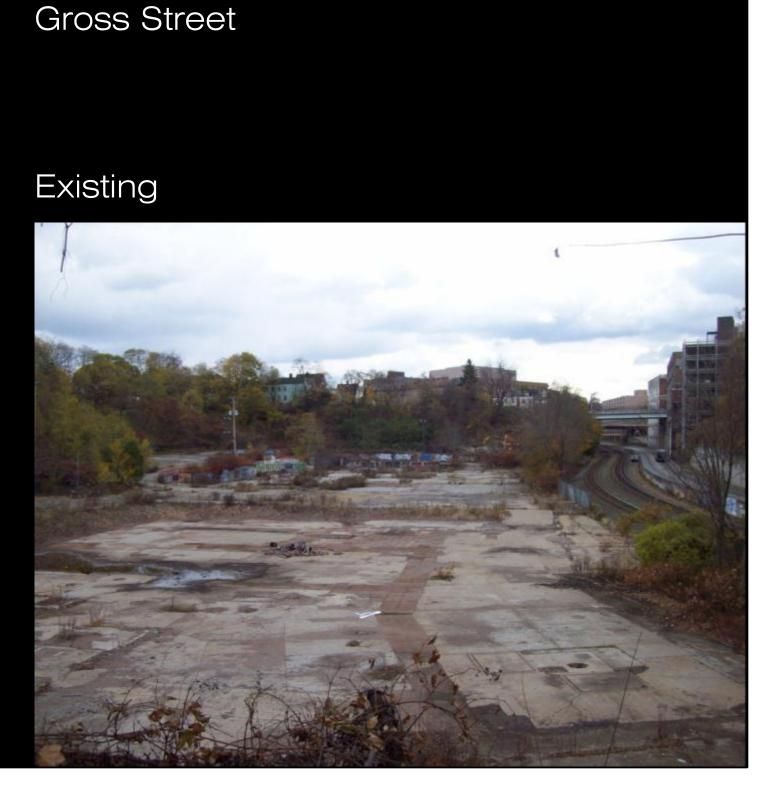
### Baum Boulevard

## Existing





Proposed



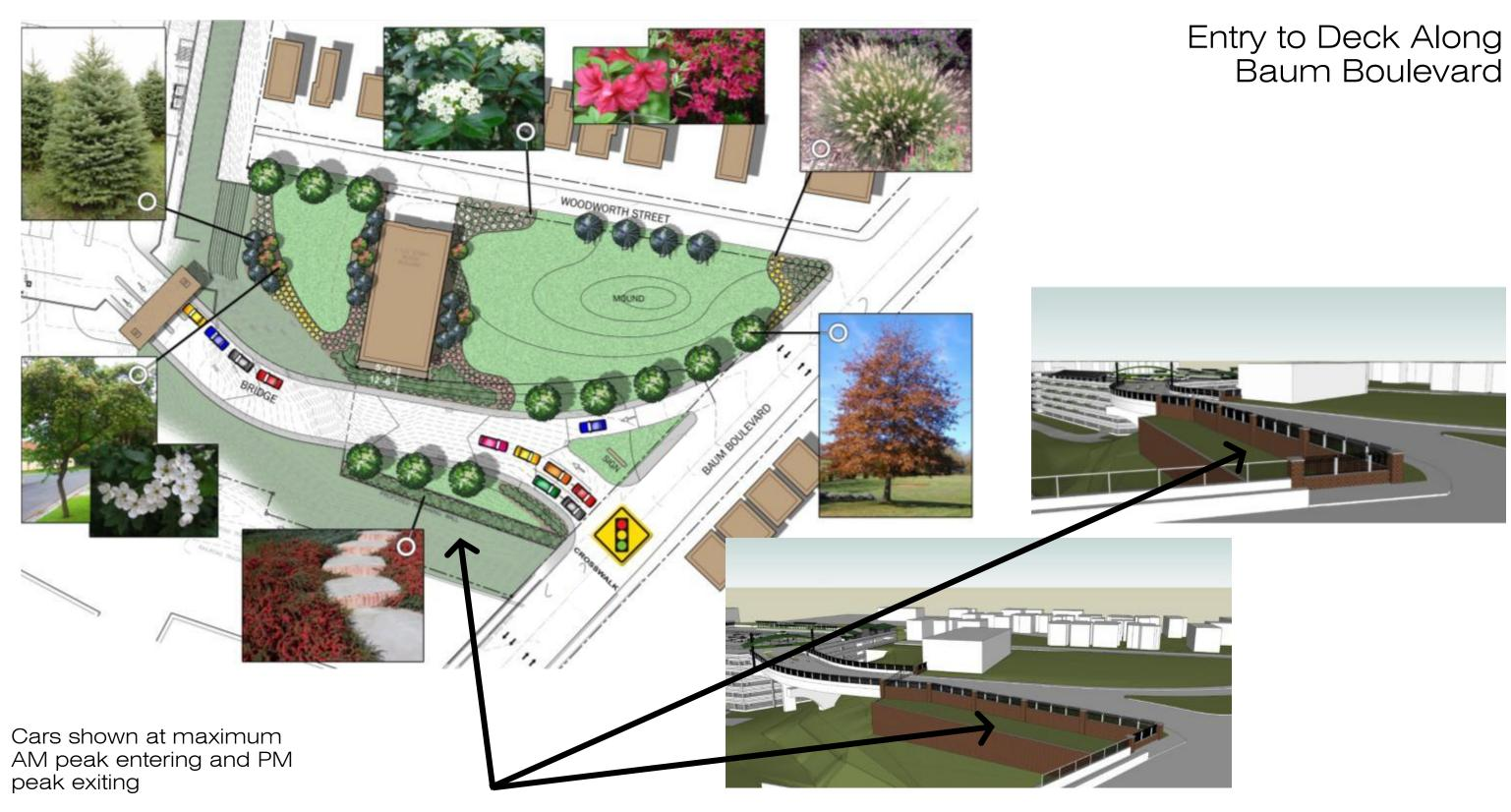


# Cypress Street


## Existing







# OUTPATIENT CENTER @ CENTRE



## Existing



Proposed

# SITE & OUTPATIENT CENTER ALONG BAUM

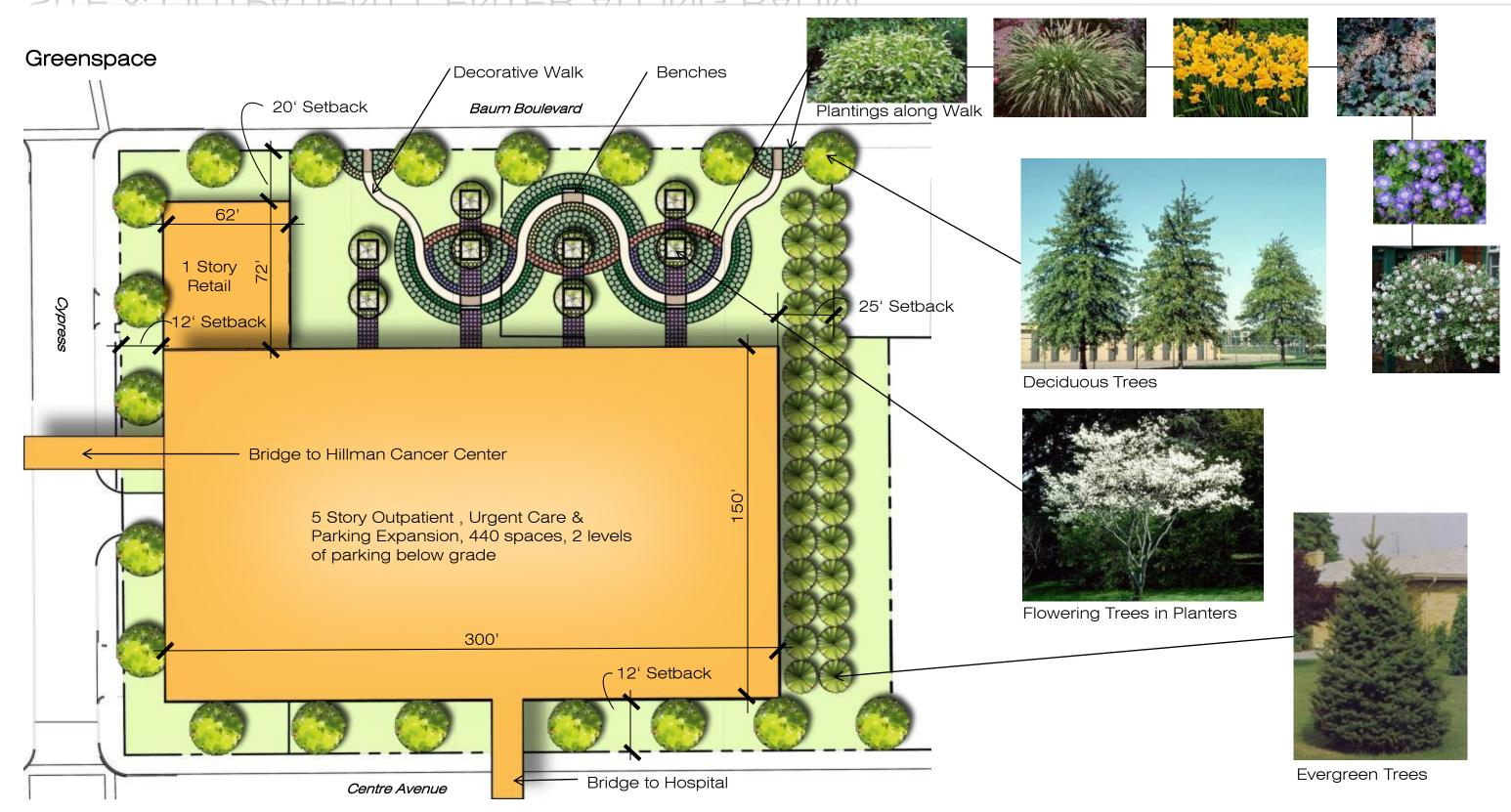



Existing



Proposed

## SITE & OUTPATIENT CENTER ALONG BAUM





# CENTER FOR INNOVATIVE SCIENCE



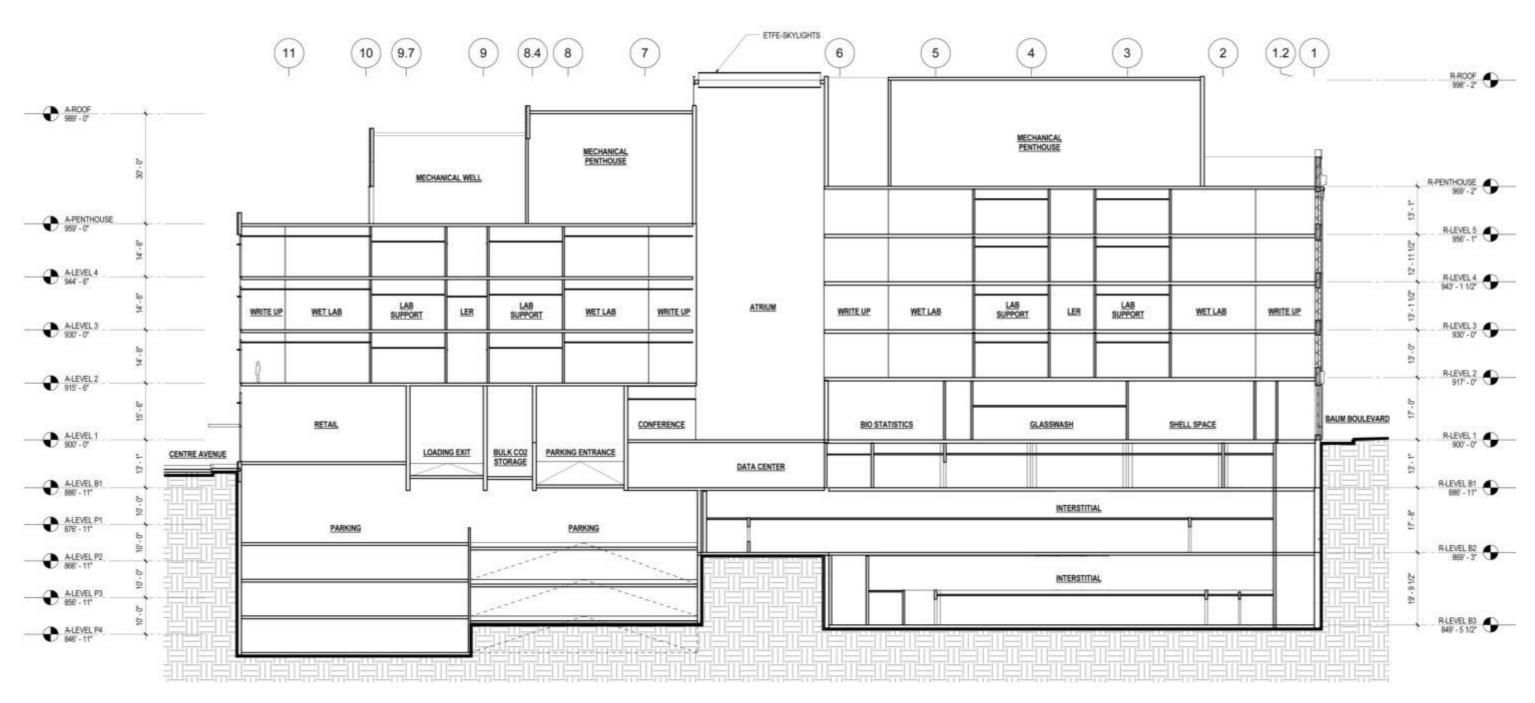




## CENTER FOR INNOVATIVE SCIENCE



## CENTER FOR INNOVATIVE SCIENCE



## TEN YEAR DEVELOPMENT ENVELOPE - ZONING MAP

### Legend

AP Residential/Commercial Planned Unit Development

EMI Educational/Medical Institution

H Hillside

LNC Local Neighborhood Commercial

P Parks & open Space

R1A - H Single Unit Attached Residential High Density

R1A -VH Single Unit Attached Residential Very High Density

R1D -VL Single Unit Detached Residential Very Low Density

R1D -L Single Unit Detached Residential Low Density

R2-M Two Unit Residential Moderate Density

R2-H Two Unit Residential High Density

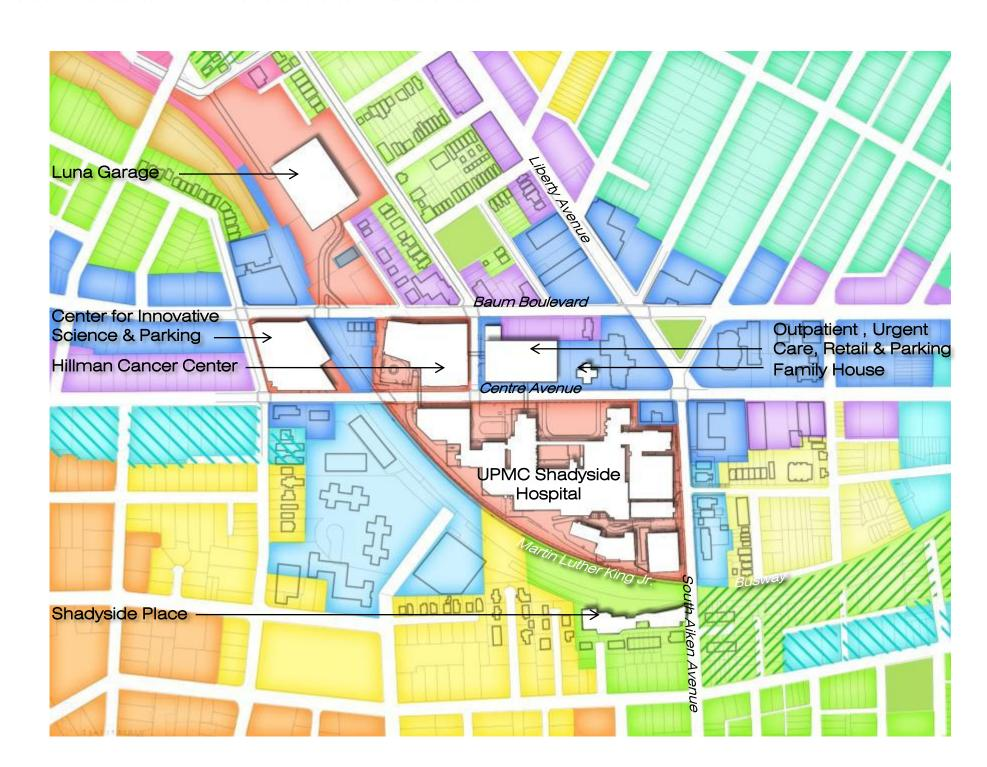
R3-M Three Unit Residential Moderate Density

RM-M Multi Unit Residential Moderate Density

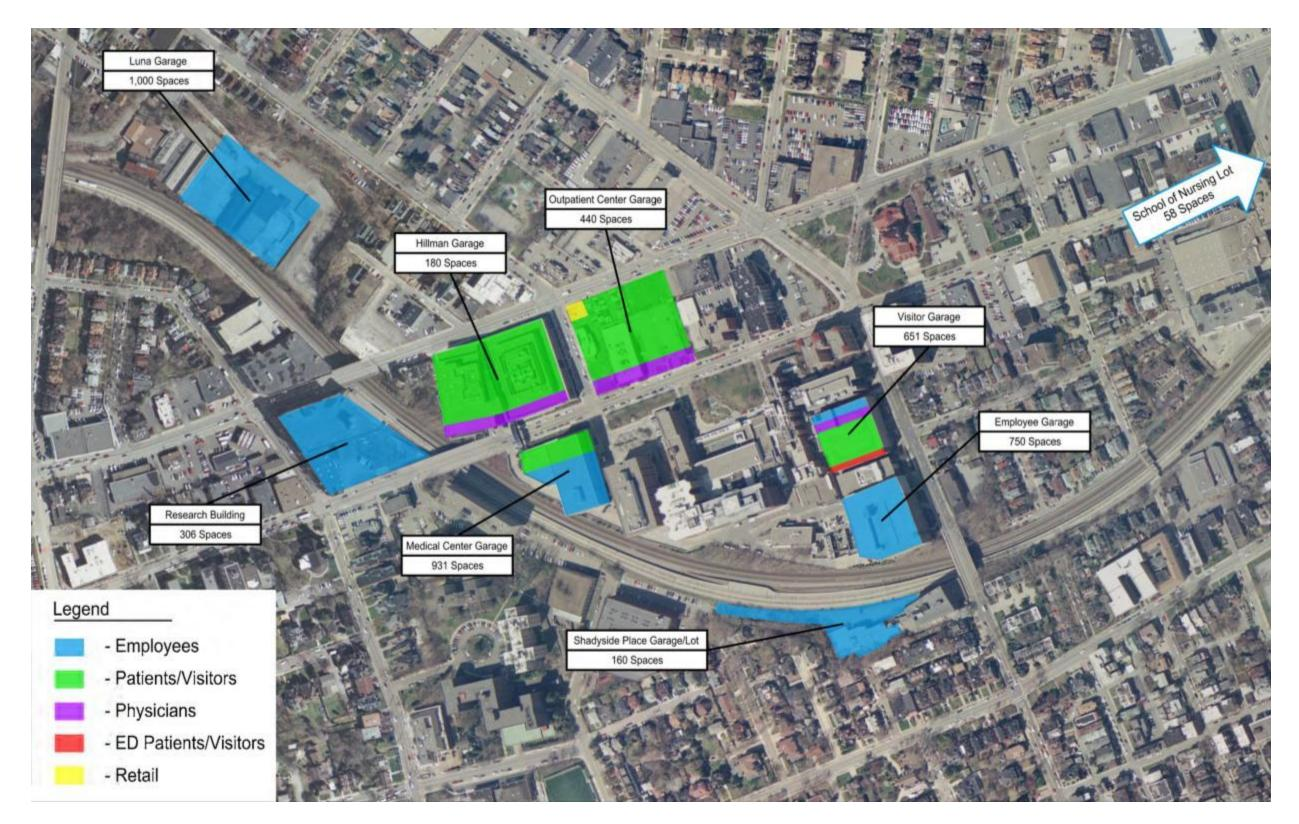
RM-H Multi Unit Residential High Density

UI Urban Industrial

UNC Urban Neighborhood Commercial

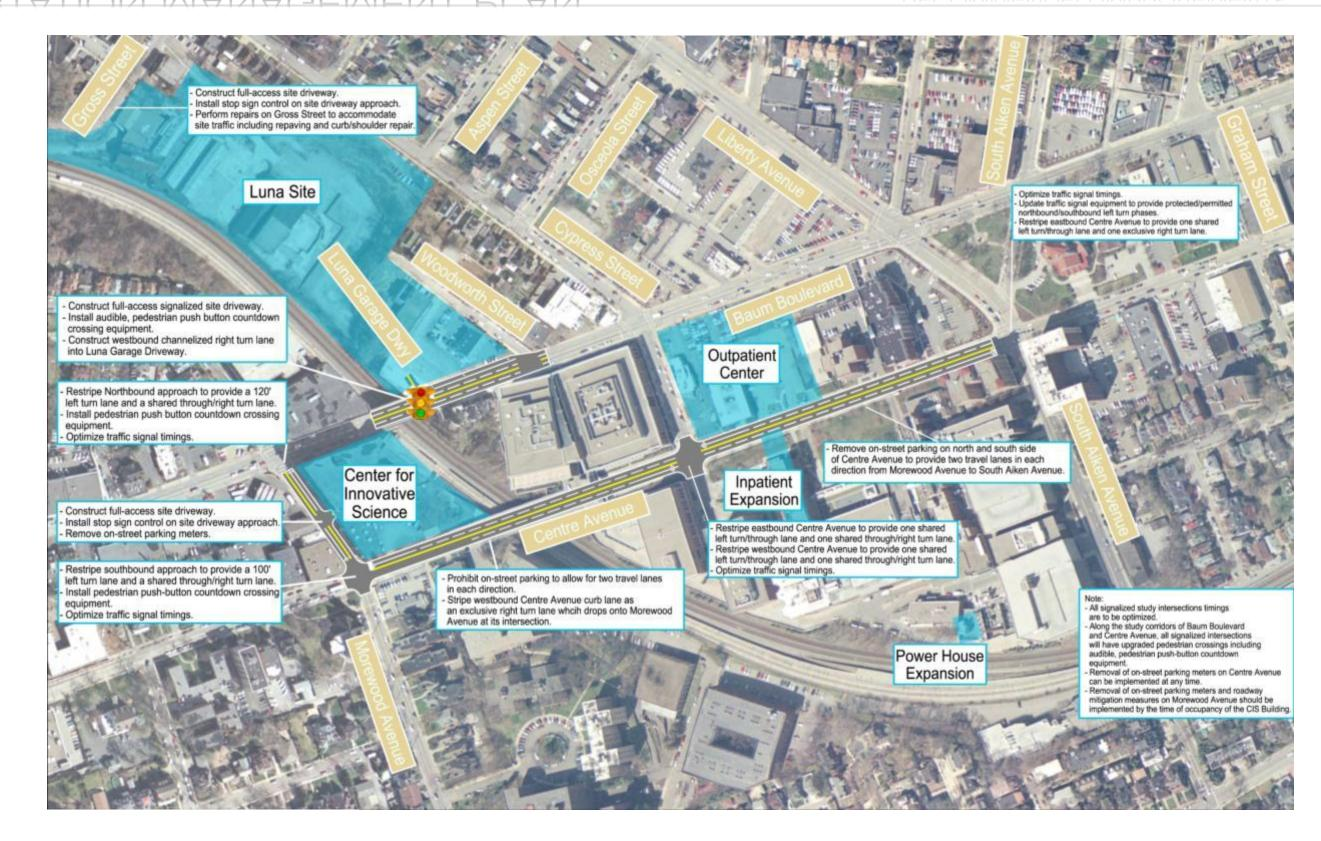


## TEN YEAR DEVELOPMENT ENVELOPE - CAMPUS PARKING



## TRANSPORTATION MANAGEMENT PLAN

### RECOMMENDED IMPROVEMENTS



## PLANNING COMMISSION QUESTIONS & DISCUSSION

- Moderating questions, John Krolicki
- All consultants and experts here to help answer or clarify

